
propscience.com

PROP REPORT



MahaRERA Number : P52000010607



WE HELP YOU MAKE THE INVESTMENT

Propscience is India's first direct to customer research-driven real estate portal specializing in residential real estate. We are not backed or associated with any builder, bank, or broking firm, nor do we offer any property management services. We are an unbiased entity focused solely on providing accurate and frequently updated information to prospective homebuyers and homeowners of under-construction properties in MMR.

We offer homebuyers and new home owners detailed information across 450+ data points along with several decision-making tools to help them make the best assessment of their prospective investment. At present we have over 2000 projects visible on our site, spread across MMR, catering to varied ticket sizes.

LOCATION

The project is in Taloja. Taloja is a locality which is situated in the northeastern part of Navi Mumbai. To decongest the main areas and fulfill the need for affordable housing, Taloja has emerged as a locality with great new residential projects and prospects. As it is a developing area, most of the important social infrastructure is available in the nearby areas like Kharghar and Kalamboli. Basic amenities such as schools, hospitals, markets, and other retail stores are present in the locality to cater to the daily needs of the local population. The industrial hub of Taloja has many small, medium, and largescale industries. Taloja is located around 12 kms away from the CBD Belapur by the Mumbai-Pune Expressway. Taloja has great connectivity to other parts of Navi Mumbai like Kharghar, Kalamboli and Vashi.

Post Office	Police Station	Municipal Ward
Taloja A.V.	Taloja Police Station	NA

Neighborhood & Surroundings

The locality is not cosmopolitan, it is dominated by people of similar communities and professions. The locality is not prone to traffic jams. The air pollution levels are 50 AQI and the noise pollution is 0 to 50 dB.

Connectivity & Infrastructure

- Chhatrapati Shivaji Maharaj International Airport 38.1 Km
- Bus Stop 210 Mtrs
- Taloja Panchnand Railway Station 1.4 Km
- NH 48 **1.2 Km**
- Apex Multispeciality Hospital 96 Mtrs
- The Elite Public School 140 Mtrs
- Little World Mall 9.8 Km
- Reliance SMART POINT 600 Mtrs

S R PLAZA

LAND & APPROVALS

Last updated on the MahaRERA website	On-Going Litigations	RERA Registered Complaints
NA	NA	1

S R PLAZA

BUILDER & CONSULTANTS

Project Funded By	Architect	Civil Contractor
NA	NA	NA

PROJECT & AMENITIES

Time Line	Size	Typography
Completed on 31st March, 2019	348 Sqmt	1 ВНК,2 ВНК

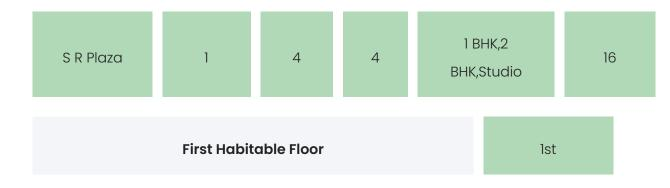
Project Amenities

Sports	NA
Leisure	NA
Business & Hospitality	NA
Eco Friendly Features	Waste Segregation,Rain Water Harvesting,Water Storage

S R PLAZA

BUILDING LAYOUT

Tower Name	Number of Lifts	Total Floors	Flats per Floor	Configurations	Dwelling Units
------------	--------------------	-----------------	-----------------------	----------------	-------------------



Services & Safety

- **Security :** Maintenance Staff,Security System / CCTV,Security Staff,Earthquake Resistant Design
- Fire Safety : NA
- **Sanitation :** The surrounding area is clean. No presence of nalas /slums /gutters /sewers
- Vertical Transportation : High Speed Elevators

S R PLAZA

FLAT INTERIORS



Flooring	Vitrified Tiles
Joinery, Fittings & Fixtures	Sanitary Fittings,Kitchen Platform,Light Fittings,Stainless Steel Sink,Concealed copper wiring,Electrical Sockets / Switch Boards
Finishing	Luster Finish Paint,Anodized Aluminum / UPVC Window Frames,Laminated flush doors
HVAC Service	Split / Box A/C Provision
Technology	ΝΑ
White Goods	ΝΑ

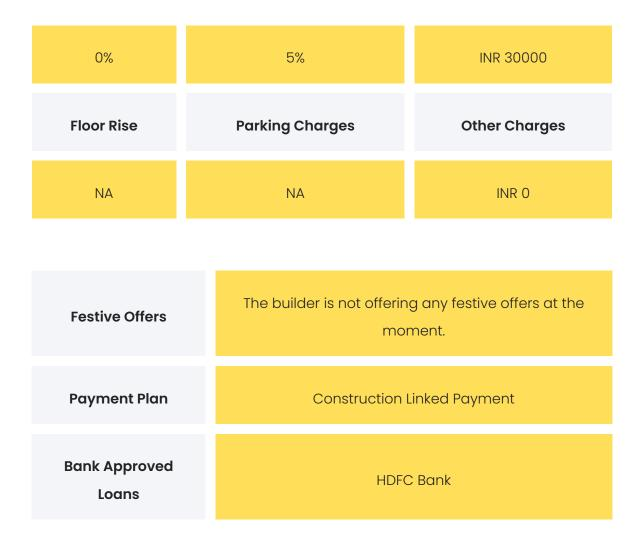
S R PLAZA

COMMERCIALS

Configuration	Rate Per Sqft	Agreement Value	Box Price
1 ВНК	INR 10211.27	INR 3625000	INR 3445000
2 BHK	INR 10181.82	INR 7280000	INR 7650000

Disclaimer: Prices mentioned are approximate value and subject to change.

GST Stamp Duty Registration



Transaction History

Details of some of the latest transactions can be viewed in Annexure A.

S R PLAZA

PROJECT PROPSCORE

Propscience uses a unique and highly proprietary algorithm to arrive at Propscores for every project it covers. This score is calculated out of 100 points. Through our detailed research we gather over 500 data points of information about each project. These data points are broken down into categories (mentioned below). An individual score is arrived at for each category and then a combined project Propscore is given. The purpose of the Propscore is to help you evaluate the distinct value you can hope to derive from each aspect of the project.

Category	Score
Place	53
Connectivity	65
Infrastructure	72
Local Environment	100
Land & Approvals	36
Project	69
People	39
Amenities	42
Building	78
Layout	49
Interiors	55
Pricing	40
Total	58/100

Disclaimer

This disclaimer is applicable to the entire project Report. The information contained in this Report has been provided by Propscience for information purposes only. This information does not constitute legal, professional, or commercial advice. Communication, content, and material within the Report may include photographs and conceptual representations of projects under development. All computergenerated images shown in the Report are only indicative of actual designs and are sourced from third party sites.

The information in this Report may contain certain technical inaccuracies and typographical errors. Any errors or omissions brought to the attention of Propscience will be corrected as soon as possible. The content of this Report is being constantly modified to meet the terms, stipulations and recommendations of the Real Estate Regulation Act, 2016 ("RERA") and rules made thereunder and may vary from the content available as of date. All content may be updated from time to time and may at times be out of date. Propscience accepts no responsibility for keeping the information in this website up to date or any liability whatsoever for any failure to do so.

While every care has been taken to ensure that the content is useful, reliable, and accurate, all content and information in the Report is provided on an "as is" and "as available" basis. Propscience does not accept any responsibility or liability with regard to the content, accuracy, legality and reliability of the information provided herein, or, for any loss or damage caused arising directly or indirectly in connection with reliance on the use of such information. No information given in the Report creates a warranty or expands the scope of any warranty that cannot be disclaimed under applicable law.

This Report may provide links to other websites owned by third parties. Any reference or mention to third party websites, projects or services is for purely informational purposes only. This information does not constitute either an endorsement or a recommendation. Propscience accepts no responsibility for the content, reliability and information provided on these third-party websites. Propscience will not be held liable for any personal information of data collected by these third parties or for any virus or destructive properties that may be present on these third-party sites.

Your use of the Report is solely at your own risk. You agree and acknowledge that you are solely responsible for any action you take based upon this content and that Propscience is not liable for the same. All details regarding a project/property provided in this Report is updated based on information available from the respective developers/owners/promoters. All such information will not be construed as an advertisement. To find out more about a project / development, please register/contact us or visit the site you are interested in. All decisions taken by you in this regard will be taken independently and Propscience will not be liable for any such loss in connection with the same. This Report is for guidance only. Your use of this Report- including any suggestions set out in the Report do not create any professional – client relationship between you and Propscience. Propscience cannot accept you as a client until certain formalities and requirements are met.